The Site to Do Business Online: A Critical Resource for SIORs

By Bruce Baker, CCIM and Richard Juge, CCIM, SIOR



Bruce Baker, CCIM, is the owner of Baker Realty Advisors, Inc., a commercial real estate consulting, brokerage, development, and management firm based in Overland Park, Kansas. He has been in the commercial real estate industry since 1983 and his company focuses on providing client-based real estate services to local and national companies.



Richard E. Juge, CCIM, CIPS, SIOR, is the broker/owner of RE/MAX Commercial, Metairie, Louisiana, a commercial real estate firm. He specializes in office and industrial leasing and sales including investment sales. He has been in commercial and investment real estate since 1988. Richard specializes in handling the needs of corporate clients on a regional basis for many national companies.

ANNMARIE – PLEASE BLOCK THIS EDITOR'S NOTE

Note: Thumbprints of screen shots are provided to give readers a general idea of reports that users are able to generate by using the STDBOnline product. Because of the size it would take in the magazine and the resolution of the screen shot, they are not sized to be readable.

In some respects, the business of commercial real estate hasn't changed as much in recent years as we might believe. Local market knowledge, connecting people and property, and solid financial analysis remain at the core of a successful career. One significant change has been the flow and type of information that practitioners can access to do their jobs. Previously, information itself was part of what the SIOR brought to the table for his or her clients and customers. Now, massive amounts of data on real estate markets at all levels are almost universally available. The challenge for SIORs is to determine what information is relevant to their business and clients, to learn how to interpret it, and to find the best way to access and integrate it within their business.

Recently, SIOR negotiated an agreement for our members to access an Internet-based suite of products and services organized under a single platform by a wholly owned subsidiary of the CCIM Institute's company, STDB, Inc. The Web site—The Site to Do Business Online

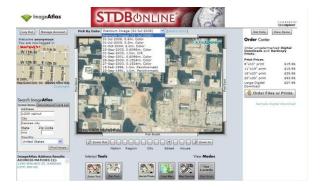
(STDB)—offers single-point access to a variety of data, including demographic trends, digital aerial imagery, flood and topography maps, and business information. While the information itself is not necessarily unique, it has been assembled and organized by commercial real estate professionals (not software engineers) so that users can easily navigate the site. And by paying careful attention to how the information is assembled for output, STDB makes it easier to quickly judge trends and opportunities.

Joseph Larkin, CCIM, CIPS, SIOR, of Larkin Commercial Properties, Inc., Albany, New York, says, "Every type of transaction will benefit from the 'power tools' that you get from the STDB! Our company uses STDB extensively and our clients are happy that we do!"

The software engine that powers STDB is provided by ESRI, the world leader in GIS technology. SIOR members can access the site either by (1) clicking on the STDBOnline link within the SIOR Intranet or (2) calling Carol Campbell at STDBOnline at 469-574-1222. There are two subscription levels that differ in the amount and type of information the user can access. This article will focus on a few of the ways that SIOR members can use the Professional Level (Premium) subscription information to enhance their business.

STDBOnline Overview for Premium Subscription

Digital Aerial Imagery: Users can access GlobeXplorer's Image Atlas of digital aerial imagery by clicking the "aerial imagery" link on the STDB home page. A new Web page appears. Once the user enters an address, city and state, or zip code, the screen displays the highest-resolution image in the database. The image can be panned or zoomed and the user can apply a street overlay tool. A topographic map tool provides a preliminary look at elevation. A map overlay tool allows users to keep the image clear of street information while allowing them to obtain street names by using a mouse over.



One feature seldom seen with online imagery is selective access to prior years' imagery of the same area. This is available via a drop-down menu at the top center of the Web page. In some cases, imagery dating back 10 years or more can be displayed, showing how an area has developed over time. The imagery is fully licensed for use and can be saved to a hard drive or emailed directly from the site. Once on a hard drive, the image can be imported into a variety of image-manipulation programs or even into Microsoft Word for further labeling or inclusion with a proposal. For an additional fee, users can obtain higher resolution prints or digital files in a variety of sizes.

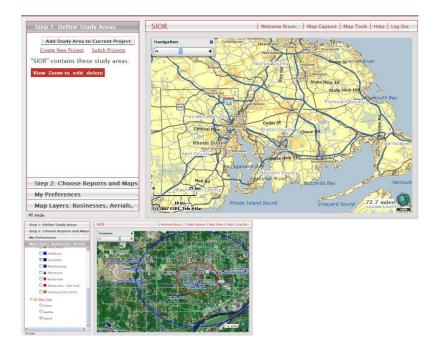
Flood Determination Maps: Another link on the STDB home page accesses flood determination maps that are supplied by Floodsource.com. The user enters address information and chooses the

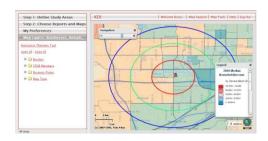
output format and colors for the legend. The FEMA flood panel map is displayed enabling the user to quickly determine if a particular property lies in a flood plain.



The digital imagery and flood hazard maps obtained from STDB provide useful information for listing presentations and marketing materials; they are also analytical tools for investigating properties for clients and customers. And because they are accessed from a single point (STDB), delivery of information is quick and easy.

Site Analysis: Also accessed from the STDB home page, the ESRI Site Analysis link connects users to a myriad of data, reports, charts, and maps, allowing the display of and interaction with more than 11,000 demographic variables and lists of nearly 13,000,000 businesses. The user may choose from several report output options, including PDF and Excel, and is able to import several data file formats into on-screen maps to display and/or overlay additional data they obtain from other sources. Many of the demographic and business variables can be displayed on thematic or colorized maps, so that SIORs can quickly spot trends or differentiate areas of opportunity.







Application


STDB tools are as relevant for industrial and office properties as they are for retail or other property types. And while nice maps, aerials, and reports make for great proposal and marketing packages, the question most of us want answered is, "How can I make money with this information?" Below are some examples of specific STDB data/reports and how they may be applied to the sale, lease, development, or analysis of industrial or office property:

Report: Current Year Employed Civilian Population 16+ by Industry

Location: Office/Industrial Express Package

Description: A colored graph showing the percentage breakdown of various business classes by industry within the study area.

Application: Find location of dominant industries, compare percentage of industries to other similar/dissimilar areas, identify market gap.



Report: Current Year-Five Year Projection Population by Industry Annual Rate


Location: Office/Industrial Express Package

Description: A colored graph showing increase/decrease by industry within the study area.

Application: Determine which industries are gaining or losing ground around a property or area.

This information can be used to target (1) industries that may be prospects for vacant

industrial/office space or (2) industries on the decline that may be targets for tenant representation assignments.



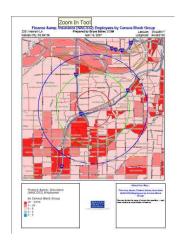
Report: Themed Map FIRE Employees

Location: Maps

Description: Color display of number of employees of a particular industry type in a study area.

Application: Quick view to determine high/low number of employees in a specific area by

industry type.



Report: Business Locator

Location: Reports

Description: Predefined or user-chosen list of businesses in the study area by SIC or NAICS code, with summary demographics on employment and extensive information on specific companies, including location, distance from chosen site, contact information, and number of employees presented in Excel format.

Application: In-depth analysis of specific companies in the study area.

	Α	В	С	D	ε	F	G	Н
1						Puein	esslo	cator
2						Dusin	CSS L	Caro
3					15		-	
4								
5								_
6							-	
7					_		-	
8	2000 Regidential Population	7,876			2006 Daubie	me Burinezz Papul		4.14
9	2006 Residential Papulation	7,539				winess/Residential		0.2
10	2011 Rezidential Papulation	7,642			100000	100000000000000000000000000000000000000	12575	333
11	Annual Papulation Growth 2006 - 2011	0.27%						
13	Data Mate: The Sales Valume cades represent th	. Callanda a. A. #500.00	0. P. #500.00	0-21 000 00	0.0 #1.000	000 - #2 000 000-1	. #2 000 C	00-
4	E-\$5,000,000-\$10,000,000;F-\$10,000,000-\$20,00							
15	N/A moans data is not availabo.	,0,000, @ - \$E0,000,000	*20,000,000,	11-420,000	,000 \$100,0	00,000,1-100,000,		ikiididii.
16	Saurce: Burinezz data provided by Acxiom, U.S.	Burnaunf the Consur 2	000 Contuc of	Panulation	and Haurina	ESBlimmocartein	2006 and	2011
17	On-demandroparty and many fram Buriness Analyst							
18			TO THE REAL PROPERTY.			diamento de la constanta de la	re surreys.	Delogramica
19	Solocted NAICS Coder: 236115, 236116, 236117, 2361	118, 236210, 236220, 237	7110,237120,2	37130, 2372	10,237310,2	37990, 238110, 238	120,23813	0,238140
05		Commence of the Commence of th						
21	Buriness Hame, Address,		lumber of			irtence from	SIC	MAICS
22	and Phone Humber	Heme	mplayees	Values	Buriness	Site in Miler	Cade	Cade
23					5			
4		GARY COLLEY	F 40	E	10	0.015W	173100	23821
5	3073 MERRIAM LN					200000		
6	KANSAS CITY, KS 66106							
	Phone: 9137898169							
28								
29		nfa	0	nto	nte	0.05 SW	171110	23822
30	3121 MERRIAM LN STE C							
31	KANSAS CITY, KS 66106							
	Phone: 9134329660							
33			20 30		S 32	0.0000000		
	SHAMROCK SELF STORAGE	JOHNWARD		В	12	0.16 SW	422604	49311
	2741 MERRIAM LN							
	KANSAS CITY, KS 66106							
37	Phone: 9132622424							
38		nta	0		nte	2.45.00	177104	23811
39 40	MUEHLBERGER AL CONCRETE CONSTRUCTION CO 2710 MERRIAM LN	nta	. 0	nto	n/«	0.18 SW	177104	23811
	KANSAS CITY, KS 66106							
	Phane: 9136212111				-			
43	F nume: 71392 IZ III							
	INTERLINK SUPPLY	nto	. 0	nfa	nte	0.2050	508702	42385
	2603 MERRIAMEN	3074	- 2			247,411	200105	46303
	KANSAS CITY, KS 66106							
	Phone: 9138314333							
48								
49	FSCINC	HASUDOSHI	20	0	12	0.37 SW	874815	54169
50	3100 S 24TH ST STEE							- 50.00
51	KANSAS CITY, KS 66106							
52	Phone: 9137223473							
53								
D.A	IRRIGATION CONSULTING & DESIGN	nta	. 0	nfa	nfo	0.37 SW	171105	23822
	3100 S 24TH ST							
55 56	KANSAS CITY, KS 66106 Phone: 9136481648							

Arie Salomon, CCIM, SIOR, of Puget Sound Properties, Bellevue, Washington, states, "STDB [is]... a tool in my arsenal when I'm trying to compete for business and differentiate myself from outside competition, and it has helped me to secure new business by providing a better set of services." Whatever type of commercial real estate business you do, STDBOnline can help you do it better.